DRIVE-BY BPO

6 BURN ROAD HUMPTULIPS, WA 98552 44682 Loan Number **\$215,000**• As-Is Value

by ClearCapital

Please Note: This report was completed with the following assumptions: Market Approach: Fair Market Price, Marketing Time: Typical. Important additional information relating to this report, including use and restrictions, is contained in an attached addendum which is an integral part of this report.

Address Inspection Date Loan Number Borrower Name	6 Burn Road, Humptulips, WA 98552 10/17/2021 44682 Catamount Properties 2018 LLC	Order ID Date of Report APN County	7667873 10/18/2021 221013120010 Grays Harbor	Property ID	31418228
Tracking IDs					
Order Tracking ID	1014_BPOs	Tracking ID 1	1014_BPOs		
Tracking ID 2		Tracking ID 3			

General Conditions						
Owner	BRECKENRIDGE PROPERTY FUND 2016 LLC	Condition Comments Subject property is in fair condition with repairs required to the				
R. E. Taxes	\$1,370	 Subject property is in fair condition with repairs required to the roof, windows, exterior paint, and landscaping. There are 				
Assessed Value	\$119,171	abandoned cars in the yard.				
Zoning Classification Residential						
Property Type SFR						
Occupancy	Vacant					
Secure?	Yes					
(Subject doors and windows are lo	ocked.)					
Ownership Type	Fee Simple					
Property Condition	Fair					
Estimated Exterior Repair Cost	\$25,000					
Estimated Interior Repair Cost	\$0					
Total Estimated Repair	\$25,000					
НОА	No					
Visible From Street	Partially Visible					
Road Type	Public					

	ata			
Location Type	Rural	Neighborhood Comments		
Local Economy	Improving	Subject neighborhood is located in rural farm, and forest land.		
Sales Prices in this Neighborhood	Low: \$150,000 High: \$250,000	City services are thirty minutes away. Neighborhood homes ar similar to the subject property.		
Market for this type of property	Increased 5 % in the past 6 months.			
Normal Marketing Days	<90			

	Subject	Listing 1 *	Listing 2	Listing 3
Street Address	6 Burn Road	610 School Rd	614 School Rd	46 Torrow Dr
City, State	Humptulips, WA	Aberdeen, WA	Aberdeen, WA	Elma, WA
Zip Code	98552	98520	98520	98541
Datasource	Tax Records	MLS	MLS	MLS
Miles to Subj.		31.43 1	31.44 1	25.15 1
Property Type	SFR	SFR	SFR	SFR
Original List Price \$	\$	\$240,000	\$240,000	\$174,900
List Price \$		\$240,000	\$240,000	\$174,900
Original List Date		08/23/2021	08/23/2021	07/08/2021
DOM · Cumulative DOM		55 · 56	55 · 56	18 · 102
Age (# of years)	67	79	79	53
Condition	Fair	Fair	Average	Fair
Sales Type		Fair Market Value	Fair Market Value	Fair Market Value
Location	Neutral ; Residential	Neutral ; Residential	Neutral ; Residential	Neutral ; Residential
View	Neutral ; Residential	Neutral ; Residential	Neutral ; Residential	Neutral ; Residential
Style/Design	1 Story Ranch/rambler	1 Story Ranch/rambler	2 Stories 2 Story	1.5 Stories 1.5 Story
# Units	1	1	1	1
Living Sq. Feet	1,604	1,662	1,044	1,240
Bdrm · Bths · ½ Bths	3 · 1	2 · 1	2 · 1	2 · 1
Total Room #	7	6	6	6
Garage (Style/Stalls)	Attached 2 Car(s)	None	None	None
Basement (Yes/No)	No	No	No	No
Basement (% Fin)	0%	0%	0%	0%
Basement Sq. Ft.				
Pool/Spa				
Lot Size	4.30 acres	0.90 acres	0.90 acres	1.15 acres
Other	Porch, patio, outbldgs	Guest house	Deck, shop	Fence

^{*} Listing 1 is the most comparable listing to the subject.

Listing Comments Why the comparable listing is superior or inferior to the subject.

- Listing 1 Superior to subject due to more square feet, and guest house. This comp is in the same condition as the subject property.
- Listing 2 Superior to subject due to better condition, and shop. This comp is located closer to city services, and has a deck.
- **Listing 3** Inferior to subject due to less square feet, fewer bedrooms, no garage, and smaller lot size. This comp is in the same condition as the subject property.

¹ Comp's "Miles to Subject" was calculated by the system.

² Comp's "Miles to Subject" provided by Real Estate Professional.

³ Subject \$/ft based upon as-is sale price.

	Subject	Sold 1	Sold 2	Sold 3 *
Street Address	6 Burn Road	528 Ocean Beach Rd	36 Panhandle	2625 Bench Dr
City, State	Humptulips, WA	Hoquiam, WA	Hoquiam, WA	Aberdeen, WA
Zip Code	98552	98550	98550	98520
Datasource	Tax Records	MLS	MLS	MLS
Miles to Subj.		24.67 1	27.42 1	28.36 1
Property Type	SFR	SFR	SFR	SFR
Original List Price \$		\$149,000	\$200,000	\$209,900
List Price \$		\$149,000	\$200,000	\$209,900
Sale Price \$		\$151,000	\$165,000	\$225,500
Type of Financing		Conventional	Cash	Conventional
Date of Sale		10/23/2020	08/24/2021	05/19/2021
DOM · Cumulative DOM	•	7 · 88	3 · 24	69 · 79
Age (# of years)	67	103	89	93
Condition	Fair	Fair	Fair	Average
Sales Type		Fair Market Value	Fair Market Value	Fair Market Value
Location	Neutral ; Residential	Neutral ; Residential	Beneficial ; Waterfront	Neutral ; Residential
View	Neutral ; Residential	Neutral ; Residential	Beneficial ; Water	Neutral ; Residential
Style/Design	1 Story Ranch/rambler	1.5 Stories 1.5 Story	1 Story Ranch/rambler	1 Story 1 Story
# Units	1	1	1	1
Living Sq. Feet	1,604	1,280	1,368	1,774
Bdrm · Bths · ½ Bths	3 · 1	3 · 2	3 · 1 · 1	3 · 1 · 1
Total Room #	7	8	7	8
Garage (Style/Stalls)	Attached 2 Car(s)	None	None	Detached 1 Car
Basement (Yes/No)	No	No	No	No
Basement (% Fin)	0%	0%	0%	0%
Basement Sq. Ft.				
Pool/Spa				
Lot Size	4.30 acres	1.86 acres	1.02 acres	.2 acres
Other	Porch, patio, outbldgs	Outbldgs	Shop, outbldgs	Shop, outbldgs, RV pkg
Net Adjustment		+\$16,000	+\$12,000	-\$10,000
Adjusted Price		\$167,000	\$177,000	\$215,500

^{*} Sold 3 is the most comparable sale to the subject.

¹ Comp's "Miles to Subject" was calculated by the system.

 $^{^{\}rm 2}$ Comp's "Miles to Subject" provided by Real Estate Professional.

³ Subject \$/ft based upon as-is sale price.

44682 Loan Number **\$215,000**• As-Is Value

Page: 4 of 15

by ClearCapital

Recent Sales - Cont.

Reasons for Adjustments Why the comparable sale is superior or inferior to the subject.

- **Sold 1** Inferior to subject due to less square feet, no garage, year built, and smaller lot size. This comp is in the same condition as the subject property.
- **Sold 2** Inferior to subject due to year built, less square feet, and smaller lot size. This comp is in the same condition as the subject property.
- **Sold 3** Superior to subject due to more square feet, more baths, better condition, shop, and outbuildings. This comp is fully fenced, and closer to city services than the subject.

Client(s): Wedgewood Inc Property ID: 31418228 Effective: 10/17/2021

6 BURN ROAD

HUMPTULIPS, WA 98552

44682 Loan Number **\$215,000**As-Is Value

by ClearCapital

Subject Sale	es & Listing Hist	ory					
Current Listing Status		Not Currently Listed		Listing History Comments			
Listing Agency/Firm			Non MLS Sale recorded 05/03/2021, from James Tobin & Jean				
Listing Agent Name		Diggle Tobin to Breckenridge Property Fund 2016 LLC, sale price					
Listing Agent Phone			\$80500. Per Grays Harbor Assessor Website.				
# of Removed Lis Months	tings in Previous 12	0					
# of Sales in Pre Months	vious 12	0					
Original List Date	Original List Price	Final List Date	Final List Price	Result	Result Date	Result Price	Source

Marketing Strategy				
	As Is Price	Repaired Price		
Suggested List Price	\$229,000	\$269,000		
Sales Price	\$215,000	\$255,000		
30 Day Price	\$200,000			
Comments Regarding Pricing St	trategy			
Subject value assigned is ba	ased on the sold, and active comp value	s after adjusting for the differences. More weight was given to the		

Subject value assigned is based on the sold, and active comp values after adjusting for the differences. More weight was given to the sold comp values, because the active comp list prices may change.

Clear Capital Quality Assurance Comments Addendum

Reviewer's The broker's as-is conclusion reflects the market for the subject. Comps are within a reasonable distance, relatively current, and accurately reflect **Notes** the subject's defining characteristics. Thus, the as-is conclusion appears to be adequately supported.

Client(s): Wedgewood Inc

Property ID: 31418228

Effective: 10/17/2021

Page: 5 of 15

Subject Photos



Front



Address Verification



Side



Side



Side



Street

Subject Photos

by ClearCapital



Other



Other



Other



Other



Other



Other

6 BURN ROAD

Subject Photos



Other

Client(s): Wedgewood Inc

Property ID: 31418228

Effective: 10/17/2021

Page: 8 of 15

Listing Photos






Front





Front





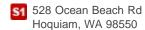
Front

6 BURN ROAD HUMPTULIPS, WA 98552

44682 Loan Number **\$215,000**• As-Is Value

by ClearCapital

Sales Photos





Front

S2 36 Panhandle Hoquiam, WA 98550

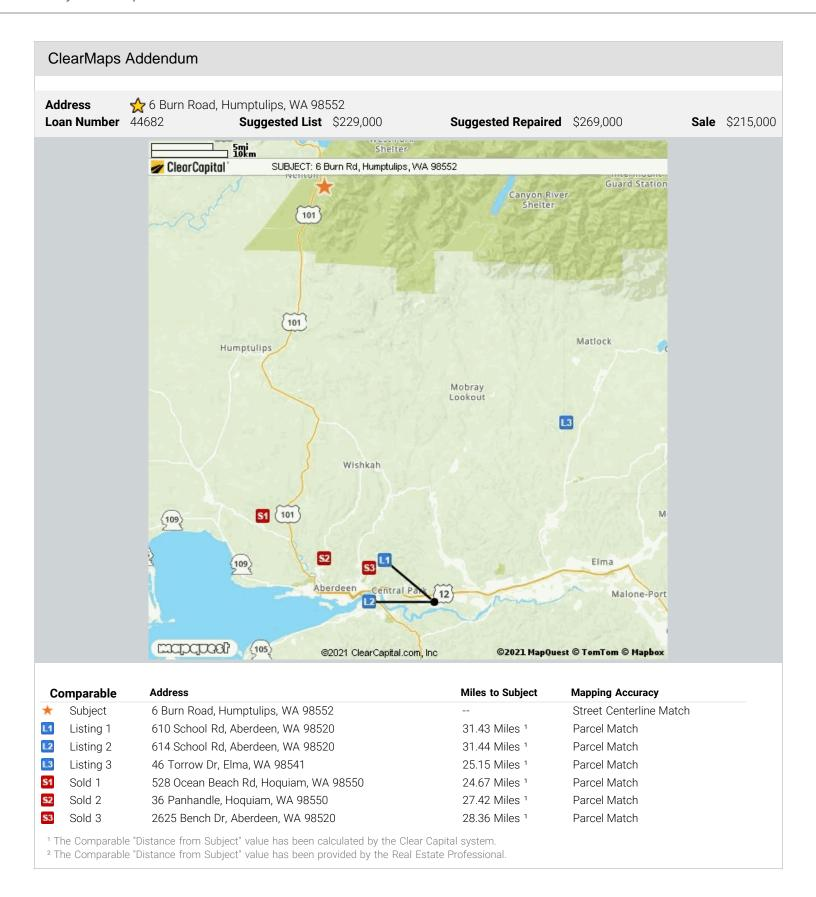


Front

2625 Bench Dr Aberdeen, WA 98520



Front



HUMPTULIPS, WA 98552

Addendum: Report Purpose

Market Approach and Market Time

The Market Approach of this report, as established by the customer, is: **Fair Market Price**. (See definition below.) The Marketing Time as specified by the customer is **Typical**. (See definition below.)

Definitions:

Fair Market Price A price at which the property would sell between a willing buyer and a willing seller neither being

compelled by undue pressure and both having reasonable knowledge of relevant facts.

Distressed Price A price at which the property would sell between a willing buyer and a seller acting under duress.

Marketing Time The amount of time the property is exposed to a pool of prospective buyers before going into contract.

The customer either specifies the number of days, requests a marketing time that is typical to the

subject's market area and/or requests an abbreviated marketing time.

Typical for Local Market The estimated time required to adequately expose the subject property to the market resulting in a

contract of sale.

Client(s): Wedgewood Inc

Property ID: 31418228

Page: 12 of 15

44682

\$215,000
• As-Is Value

HUMPTULIPS, WA 98552 Loan Number

Addendum: Report Purpose - cont.

Report Instructions

by ClearCapital

This section shows the instructions that were approved by the customer and provided to the broker prior to completing the report. Instructions last updated: 7/17/2017

Purpose:

Please determine a fair market price for this property at which it would sell in a typical marketing time for the area.

Customer Specific Requests:

If the property is commercial or mixed use, please stop and contact Clear Capital as soon as possible

Form Help:

There are blue question marks (?) throughout this form. These are designed to offer guidance for that particular section of the form. Please click on them for help.

Comparable Requirements:

- 1. Please use fair market comps from the same neighborhood, block or subdivision whenever possible.
- 2. Please only use REO comparables if the market is driven by REOs and they are comparable in characteristics and condition.
- 3. Please use comps that have closed in the past 3 months to show the current market conditions or comment in the report if this is not possible. In rapidly changing markets, active listing comps should be given equal or greater weight than sold comps in your analysis. Standard Instructions:
- 1. Clear Capital Code Of Conduct Please make sure that you are always abiding by the Clear Capital Code of Conduct when completing valuation reports.
- 2. If the subject is currently listed, please consider all available information pertaining to the subject's condition. This information should be utilized when developing the assumption of the subject's condition.
- 3. Use the subject characteristics provided in the report Grid (if preloaded) to evaluate the property. This information is from a full interior appraisal and is assumed to be most accurate. If your inspection reveals obvious inaccuracies, please explain in the narrative of the report.
- 4. Include sufficient detail to help our mutual customer gain a complete understanding of the subject's neighborhood such as neighborhood desirability, amenities, parks, schools, commercial or industrial influences, REO activity, traffic, board-up-homes, etc.
- 5. Do not approach occupants or owners.
- 6. If the subject is a Commercial property, contact Clear Capital immediately at 530-582-5011 for direction on how to proceed with the report.
- 7. Please do not accept if you or your office has completed a report on this property in the last month, are currently listing this property, or have any vested interest in the subject property.
- 8. Clear Capital does not allow any log ins from IP addresses from foreign countries. This includes, but is not limited to; data entry services, form completion services, etc. Also, it is against Clear Capital code of conduct to share your password with anyone who is not a W2 employee in your office.
- 9. Clear Capital and our mutual customers greatly appreciate your expertise. If you cannot personally inspect the property, select comparables, and determine a price for the subject, please do not accept this report. Per the standards and guidelines adopted by Clear Capital and other industry leaders, the use of assistants to complete any of the aforementioned tasks is not permitted.

Client(s): Wedgewood Inc

Property ID: 31418228

Page: 13 of 15

6 BURN ROAD HUMPTULIPS, WA 98552

44682 Loan Number **\$215,000**• As-Is Value

by ClearCapital

Report Instructions - cont.

Due to the importance of an independent opinion of price, please do not discuss your price with anyone or be influenced by list price, pending offers, accept comp packets, repair estimates or the listing agent's opinion.

1. One current, original photo of the front of the subject 2. One address verification photo 3. One street scene photo looking down the street 4. MLS listing and sold comp photos required, please comment if no MLS.

Client(s): Wedgewood Inc Property ID: 31418228 Effective: 10/17/2021 Page: 14 of 15

6 BURN ROAD

44682 Loan Number **\$215,000**As-Is Value

HUMPTULIPS, WA 98552

Broker Information

by ClearCapital

Broker Name Newell Flood Company/Brokerage Better Properties Longview

License No 24529 **Address** 9237 Applegate Lp SW Rochester

License Expiration 03/27/2022 License State WA

Phone 3602613350 Email newellflood@gmail.com

Broker Distance to Subject 55.54 miles **Date Signed** 10/18/2021

By confirming the above contact and real estate license information and submitting the report, the above signed hereby certifies and agrees that: 1) I personally took the pictures, selected comparables, and determined the price conclusion. 2) To the best of my knowledge, the statements of fact contained in this report are true and correct. 3) The reported analyses, opinions, and conclusions are my personal, impartial, and unbiased professional analyses, opinions, and conclusions. 4) I have no present or prospective interest in the property that is the subject of this report and no personal interest with respect to the parties involved. 5) I have no bias with respect to the property that is the subject of this report or to the parties involved with this assignment. 6) My compensation for completing this assignment is not contingent upon the development or reporting of a predetermined price point. 7) I did not base, either partially or completely, my analysis and/or opinion and conclusions in this report on race, color, religion, sex, age, marital status, handicap, familial status, or national origin of either the prospective owners or occupants of the subject property or of the present owners or occupants of the properties in the vicinity of the subject property or on any other basis prohibited by law. 8) I maintain errors and omissions insurance, to the extent required by state law, for all liability associated with the preparation of this Report.

Disclaimer

If this report is developed as a brokers price opinion, this brokers price opinion is not an appraisal as defined in chapter 18.140 RCW and has been prepared by a real estate licensee, licensed under chapter 18.85 RCW, who IS/IS NOT also state-certified or state-licensed as a real estate appraiser under chapter 18.140 RCW.

If this report is developed as an Evaluation, this Evaluation is not an appraisal as defined in chapter 18.140 RCW and has been prepared by a real estate licensee, licensed under chapter 18.85 RCW who IS/IS NOT also state-certified or state-licensed as a real estate appraiser under chapter 18.140 RCW.

Unless otherwise specifically agreed to in writing:

The intended purpose of this report is to assist the Clear Capital account holder in making decisions within the scope of applicable statutory and regulatory requirements and performing required due diligence. This document is provided solely for the use of the Clear Capital account holder and not any other party, is not intended as any guarantee of value and/or condition of the subject property and should not be relied on as such. In the event that this document is found to be defective, incorrect, negligently prepared or unfit for its authorized use, Clear Capital's sole liability shall be to promptly refund the total fee expended by the account holder for this report or to replace it at no charge to the account holder, but in no event shall Clear Capital be responsible to the account holder for any indirect or consequential damages whatsoever. This warranty is in lieu of all other warranties, express or implied, except where otherwise required by law. The account holder shall notify Clear Capital within thirty (30) days of this report's delivery to the account holder if it believes that this document is defective, incorrect, negligently prepared or unfit for its authorized use. Under no circumstances may Clear Capital forms or their contents be published, copied, replicated, or mimicked.

Client(s): Wedgewood Inc Property ID: 31418228 Effective: 10/17/2021 Page: 15 of 15