## 720 GABRIEL MILLS DRIVE ROUND ROCK, TEXAS 78664

53164 Loan Number **\$384,000**• As-Is Value

by ClearCapital

Please Note: This report was completed with the following assumptions: Market Approach: Fair Market Price, Marketing Time: Typical. Important additional information relating to this report, including use and restrictions, is contained in an attached addendum which is an integral part of this report.

Address Inspection Date Loan Number Borrower Name	720 Gabriel Mills Drive, Round Rock, TEXAS 78664 04/14/2023 53164 Breckenridge Property Fund 2016 LLC	Order ID Date of Report APN County	8697198 04/14/2023 R506531 Williamson	Property ID	34103030
Tracking IDs					
Order Tracking ID	04.13.23 BPO Request	Tracking ID 1	04.13.23 BPO Requ	est	
Tracking ID 2		Tracking ID 3			

General Conditions						
Owner	Stoner Myrna J & The Estate Of Todd B Stoner	Condition Comments  Home and landscaping seem to have been maintained well as noted from doing an exterior drive by inspection. Subject has				
R. E. Taxes	\$5,691					
Assessed Value	\$467,842	good functional utility and conforms well within the				
Zoning Classification	Residential	neighborhood.				
Property Type	SFR					
Occupancy	Occupied					
Ownership Type	Fee Simple					
Property Condition	Average					
Estimated Exterior Repair Cost	\$0					
Estimated Interior Repair Cost	\$0					
Total Estimated Repair	\$0					
НОА	TURTLE CREEK VILLAGE unknown					
Association Fees	\$50 / Month (Other: code)					
Visible From Street	Visible					
Road Type	Public					

Neighborhood & Market Data					
Location Type	Suburban	Neighborhood Comments			
Local Economy	Stable	Home is within an area that is centrally located and where			
Sales Prices in this Neighborhood	Low: \$195,000 High: \$700,000	homeowners enjoy easy access to local conveniences, shoppin schools, parks and other places of interest.			
Market for this type of property	Decreased 16 % in the past 6 months.				
Normal Marketing Days	<90				

by ClearCapital

	Subject	Listing 1	Listing 2	Listing 3 *
Street Address	720 Gabriel Mills Drive	516 Lookout Tree Ln	1633 E Mesa Park Dr	1971 Prairie Rock Way
City, State	Round Rock, TEXAS	Round Rock, TX	Round Rock, TX	Round Rock, TX
· ·	, , , , , , , , , , , , , , , , , , ,	,	,	
Zip Code	78664	78664	78664	78664
Datasource	Tax Records	MLS	MLS	MLS
Miles to Subj.		0.26 1	0.81 1	0.30 1
Property Type	SFR	SFR	SFR	SFR
Original List Price \$	\$	\$450,000	\$387,000	\$415,000
List Price \$		\$375,000	\$387,000	\$415,000
Original List Date		07/24/2022	03/18/2023	03/23/2023
DOM · Cumulative DOM		262 · 264	26 · 27	19 · 22
Age (# of years)	12	10	17	20
Condition	Average	Average	Average	Average
Sales Type		Fair Market Value	Fair Market Value	Fair Market Value
Location	Neutral ; Residential	Neutral ; Residential	Neutral ; Residential	Neutral ; Residential
View	Neutral ; Residential	Neutral ; Residential	Neutral ; Residential	Neutral ; Residential
Style/Design	2 Stories Conventional	2 Stories Conventional	1 Story Conventional	2 Stories Conventional
# Units	1	1	1	1
Living Sq. Feet	1,934	1,787	2,052	1,919
Bdrm · Bths · ½ Bths	3 · 2 · 1	3 · 2 · 1	3 · 2	3 · 2 · 1
Total Room #	6	6	6	6
Garage (Style/Stalls)	Attached 2 Car(s)	Attached 2 Car(s)	Attached 2 Car(s)	Attached 2 Car(s)
Basement (Yes/No)	No	No	No	No
Basement (% Fin)	0%	0%	0%	0%
Basement Sq. Ft.				
Pool/Spa				
Lot Size	0.13 acres	0.09 acres	0.16 acres	0.15 acres
Other	None	None	None	None

<sup>\*</sup> Listing 3 is the most comparable listing to the subject.

<sup>&</sup>lt;sup>1</sup> Comp's "Miles to Subject" was calculated by the system.

<sup>&</sup>lt;sup>2</sup> Comp's "Miles to Subject" provided by Real Estate Professional.

<sup>&</sup>lt;sup>3</sup> Subject \$/ft based upon as-is sale price.

53164 Loan Number **\$384,000**As-Is Value

by ClearCapital

## Current Listings - Cont.

**Listing Comments** Why the comparable listing is superior or inferior to the subject.

- **Listing 1** Inferior, less interior gla than subject property. Property is located near major roadways and shopping areas. Home appears to be in similar condition to neighboring homes. Style conforms to other homes in the area. No negative externalities that would influence value.
- **Listing 2** Superior, More interior gla than subject Property. The property is located near major roadways and shopping areas. The home appears to be in a similar condition to neighboring homes. Style conforms to other homes in the area. No negative externalities would influence value.
- **Listing 3** Equal, similar due to size and condition. The property is located near major roadways and shopping areas. The home appears to be in a similar condition to neighboring homes. Style conforms to other homes in the area. No negative externalities would influence value.

Client(s): Wedgewood Inc

Property ID: 34103030

Effective: 04/14/2023 Page: 3 of 14

by ClearCapital

	Subject	Sold 1	Sold 2 *	Sold 3
Street Address	720 Gabriel Mills Drive	816 Gabriel Mills Dr	1624 Willow Vis	2107 Logan Dr
City, State	Round Rock, TEXAS	Round Rock, TX	Round Rock, TX	Round Rock, TX
Zip Code	78664	78664	78664	78664
Datasource	Tax Records	MLS	MLS	MLS
Miles to Subj.		0.20 1	0.15 1	0.55 1
Property Type	SFR	SFR	SFR	SFR
Original List Price \$		\$460,000	\$449,500	\$424,500
List Price \$		\$399,999	\$399,900	\$399,500
Sale Price \$		\$385,000	\$390,000	\$392,500
Type of Financing		Conventional	Conventional	Conventional
Date of Sale		10/27/2022	11/21/2022	11/29/2022
DOM · Cumulative DOM		82 · 113	50 · 80	31 · 66
Age (# of years)	12	10	9	36
Condition	Average	Average	Average	Average
Sales Type		Fair Market Value	Fair Market Value	Fair Market Value
Location	Neutral ; Residential	Neutral ; Residential	Neutral ; Residential	Neutral ; Residential
View	Neutral ; Residential	Neutral ; Residential	Neutral ; Residential	Neutral ; Residential
Style/Design	2 Stories Conventional	2 Stories Conventional	2 Stories Conventional	1 Story Conventional
# Units	1	1	1	1
Living Sq. Feet	1,934	1,776	2,079	1,869
Bdrm · Bths · ½ Bths	3 · 2 · 1	3 · 2 · 1	3 · 2 · 1	3 · 2
Total Room #	6	6	6	6
Garage (Style/Stalls)	Attached 2 Car(s)	Attached 2 Car(s)	Attached 2 Car(s)	Attached 2 Car(s)
Basement (Yes/No)	No	No	No	No
Basement (% Fin)	0%	0%	0%	0%
Basement Sq. Ft.				
Pool/Spa				
Lot Size	0.13 acres	0.12 acres	0.15 acres	0.15 acres
Other	None	None	None	None
Net Adjustment		+\$7,409	-\$6,800	+\$3,048
Adjusted Price		\$392,409	\$383,200	\$395,548

<sup>\*</sup> Sold 2 is the most comparable sale to the subject.

<sup>&</sup>lt;sup>1</sup> Comp's "Miles to Subject" was calculated by the system.

 $<sup>^{\</sup>rm 2}$  Comp's "Miles to Subject" provided by Real Estate Professional.

<sup>&</sup>lt;sup>3</sup> Subject \$/ft based upon as-is sale price.

53164 Loan Number **\$384,000**As-Is Value

by ClearCapital

## Recent Sales - Cont.

Reasons for Adjustments Why the comparable sale is superior or inferior to the subject.

- **Sold 1** Inferior, less interior gla than subject property. Property is located near major roadways and shopping areas. Home appears to be in similar condition to neighboring homes. Style conforms to other homes in the area. No negative externalities that would influence value. +\$7,409
- **Sold 2** Equal, similar due to size and condition. Property is located near major roadways and shopping areas. Home appears to be in similar condition to neighboring homes. Style conforms to other homes in the area. No negative externalities that would influence value. -\$6,800 Superior gla
- **Sold 3** Superior, More interior gla than subject Property. Property is located near major roadways and shopping areas. Home appears to be in similar condition to neighboring homes. Style conforms to other homes in the area. No negative externalities that would influence value. +\$3,048 Inferior GLA

Client(s): Wedgewood Inc Property ID: 34103030

Effective: 04/14/2023

Page: 5 of 14

## 720 GABRIEL MILLS DRIVE

ROUND ROCK, TEXAS 78664

53164 Loan Number **\$384,000**As-Is Value

by ClearCapital

Subject Sal	es & Listing Hist	ory					
Current Listing Status Not Currently Listed			isted	Listing History Comments			
Listing Agency/Firm		None Noted.					
Listing Agent Na	me						
Listing Agent Ph	one						
# of Removed Li Months	stings in Previous 12	0					
# of Sales in Pre Months	vious 12	0					
Original List Date	Original List Price	Final List Date	Final List Price	Result	Result Date	Result Price	Source

Marketing Strategy					
	As Is Price	Repaired Price			
Suggested List Price	\$384,900	\$384,900			
Sales Price	\$384,000	\$384,000			
30 Day Price	\$373,000				
Comments Regarding Pricing St	Comments Regarding Pricing Strategy				

I went back 6 months, out in distance 1 mile and was able to find comps which fit the bpo requirements. The comps used are the best possible currently available comps within 1 mile and the adjustments are sufficient for this area to account for the differences in the subject and comps.

## Clear Capital Quality Assurance Comments Addendum

**Reviewer's** The broker's as-is conclusion reflects the market for the subject. Comps are within a reasonable distance, relatively current, and accurately reflect **Notes** the subject's defining characteristics. Thus, the as-is conclusion appears to be adequately supported.

Client(s): Wedgewood Inc

Property ID: 34103030

# **Subject Photos**



Front



Address Verification

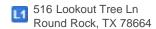


Side



Street

# **Listing Photos**



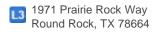


Front





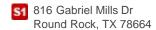
Front





Front

## **Sales Photos**





Front

\$2 1624 Willow Vis Round Rock, TX 78664



Front

2107 Logan Dr Round Rock, TX 78664



Front

by ClearCapital

### ClearMaps Addendum **Address** ☆ 720 Gabriel Mills Drive, Round Rock, TEXAS 78664 Loan Number 53164 Suggested List \$384,900 **Sale** \$384,000 Suggested Repaired \$384,900 Clear Capital SUBJECT: 720 Gabriel Mills Dr, Round Rock, TX 78664 London Rd. E Mesa Park Dr. Plateau Vista Blvd Wroxton Wy. ᇟ E Palm Valley Blvd Grimes Blvd **S1** Creek Dr mapapagg? @2023 ClearCapital.com, Inc. **Mapping Accuracy** Address Miles to Subject Comparable Subject 720 Gabriel Mills Drive, Round Rock, Texas 78664 Parcel Match L1 Listing 1 516 Lookout Tree Ln, Round Rock, TX 78664 0.26 Miles 1 Parcel Match Listing 2 1633 E Mesa Park Dr, Round Rock, TX 78664 0.81 Miles <sup>1</sup> Parcel Match Listing 3 1971 Prairie Rock Way, Round Rock, TX 78664 0.30 Miles 1 Parcel Match **S1** Sold 1 816 Gabriel Mills Dr, Round Rock, TX 78664 0.20 Miles 1 Parcel Match S2 Sold 2 1624 Willow Vis, Round Rock, TX 78664 0.15 Miles 1 Parcel Match **S**3 Sold 3 2107 Logan Dr, Round Rock, TX 78664 0.55 Miles <sup>1</sup> Parcel Match <sup>1</sup> The Comparable "Distance from Subject" value has been calculated by the Clear Capital system. <sup>2</sup> The Comparable "Distance from Subject" value has been provided by the Real Estate Professional.

53164 Loan Number **\$384,000**As-Is Value

by ClearCapital

## Addendum: Report Purpose

## Market Approach and Market Time

The Market Approach of this report, as established by the customer, is: **Fair Market Price**. (See definition below.) The Marketing Time as specified by the customer is **Typical**. (See definition below.)

Definitions:

Fair Market Price A price at which the property would sell between a willing buyer and a willing seller neither being

compelled by undue pressure and both having reasonable knowledge of relevant facts.

Distressed Price A price at which the property would sell between a willing buyer and a seller acting under duress.

Marketing Time The amount of time the property is exposed to a pool of prospective buyers before going into contract.

The customer either specifies the number of days, requests a marketing time that is typical to the

subject's market area and/or requests an abbreviated marketing time.

Typical for Local Market The estimated time required to adequately expose the subject property to the market resulting in a

contract of sale.

Client(s): Wedgewood Inc

Property ID: 34103030

Effective: 04/14/2023 Page: 11 of 14

53164 Loan Number **\$384,000**As-Is Value

by ClearCapital

## Addendum: Report Purpose - cont.

### **Report Instructions**

This section shows the instructions that were approved by the customer and provided to the broker prior to completing the report. Instructions last updated: 7/17/2017

Purpose:

Please determine a fair market price for this property at which it would sell in a typical marketing time for the area.

Customer Specific Requests:

\*\*If the property is commercial or mixed use, please stop and contact Clear Capital as soon as possible\*\*

Form Help:

There are blue question marks (?) throughout this form. These are designed to offer guidance for that particular section of the form. Please click on them for help.

Comparable Requirements:

- 1. Please use fair market comps from the same neighborhood, block or subdivision whenever possible.
- 2. Please only use REO comparables if the market is driven by REOs and they are comparable in characteristics and condition.
- 3. Please use comps that have closed in the past 3 months to show the current market conditions or comment in the report if this is not possible. In rapidly changing markets, active listing comps should be given equal or greater weight than sold comps in your analysis. Standard Instructions:
- 1. Clear Capital Code Of Conduct Please make sure that you are always abiding by the Clear Capital Code of Conduct when completing valuation reports.
- 2. If the subject is currently listed, please consider all available information pertaining to the subject's condition. This information should be utilized when developing the assumption of the subject's condition.
- 3. Use the subject characteristics provided in the report Grid (if preloaded) to evaluate the property. This information is from a full interior appraisal and is assumed to be most accurate. If your inspection reveals obvious inaccuracies, please explain in the narrative of the report.
- 4. Include sufficient detail to help our mutual customer gain a complete understanding of the subject's neighborhood such as neighborhood desirability, amenities, parks, schools, commercial or industrial influences, REO activity, traffic, board-up-homes, etc.
- 5. Do not approach occupants or owners.
- 6. If the subject is a Commercial property, contact Clear Capital immediately at 530-582-5011 for direction on how to proceed with the report.
- 7. Please do not accept if you or your office has completed a report on this property in the last month, are currently listing this property, or have any vested interest in the subject property.
- 8. Clear Capital does not allow any log ins from IP addresses from foreign countries. This includes, but is not limited to; data entry services, form completion services, etc. Also, it is against Clear Capital code of conduct to share your password with anyone who is not a W2 employee in your office.
- 9. Clear Capital and our mutual customers greatly appreciate your expertise. If you cannot personally inspect the property, select comparables, and determine a price for the subject, please do not accept this report. Per the standards and guidelines adopted by Clear Capital and other industry leaders, the use of assistants to complete any of the aforementioned tasks is not permitted.

Client(s): Wedgewood Inc

Property ID: 34103030

Page: 12 of 14

53164 Loan Number **\$384,000**As-Is Value

by ClearCapital

## Report Instructions - cont.

Due to the importance of an independent opinion of price, please do not discuss your price with anyone or be influenced by list price, pending offers, accept comp packets, repair estimates or the listing agent's opinion.

1. One current, original photo of the front of the subject 2. One address verification photo 3. One street scene photo looking down the street 4. MLS listing and sold comp photos required, please comment if no MLS.

Client(s): Wedgewood Inc Property ID: 34103030 Effective: 04/14/2023 Page: 13 of 14

53164 Loan Number **\$384,000**• As-Is Value

by ClearCapital

#### **Broker Information**

Broker Name Robert Hernandez Company/Brokerage eXp Realty

License No 507138 Address 10510 McMillian Dr Austin TX

78753

**License Expiration** 07/31/2023 **License State** TX

Phone5127843385Emailbuyhomesnow@hotmail.com

**Broker Distance to Subject** 9.68 miles **Date Signed** 04/14/2023

By confirming the above contact and real estate license information and submitting the report, the above signed hereby certifies and agrees that: 1) I personally took the pictures, selected comparables, and determined the price conclusion. 2) To the best of my knowledge, the statements of fact contained in this report are true and correct. 3) The reported analyses, opinions, and conclusions are my personal, impartial, and unbiased professional analyses, opinions, and conclusions. 4) I have no present or prospective interest in the property that is the subject of this report and no personal interest with respect to the parties involved. 5) I have no bias with respect to the property that is the subject of this report or to the parties involved with this assignment. 6) My compensation for completing this assignment is not contingent upon the development or reporting of a predetermined price point. 7) I did not base, either partially or completely, my analysis and/or opinion and conclusions in this report on race, color, religion, sex, age, marital status, handicap, familial status, or national origin of either the prospective owners or occupants of the subject property or of the present owners or occupants of the properties in the vicinity of the subject property or on any other basis prohibited by law. 8) I maintain errors and omissions insurance, to the extent required by state law, for all liability associated with the preparation of this Report.

#### **Disclaimer**

THIS REPORT SHOULD NOT BE CONSIDERED AN APPRAISAL. In making any decision that relies upon my work, you should know that I have not followed the guidelines for development of an appraisal or analysis contained in the Uniform Standards of Professional Appraisal Practice of the Appraisal Foundation.

#### Unless otherwise specifically agreed to in writing:

The intended purpose of this report is to assist the Clear Capital account holder in making decisions within the scope of applicable statutory and regulatory requirements and performing required due diligence. This document is provided solely for the use of the Clear Capital account holder and not any other party, is not intended as any guarantee of value and/or condition of the subject property and should not be relied on as such. In the event that this document is found to be defective, incorrect, negligently prepared or unfit for its authorized use, Clear Capital's sole liability shall be to promptly refund the total fee expended by the account holder for this report or to replace it at no charge to the account holder, but in no event shall Clear Capital be responsible to the account holder for any indirect or consequential damages whatsoever. This warranty is in lieu of all other warranties, express or implied, except where otherwise required by law. The account holder shall notify Clear Capital within thirty (30) days of this report's delivery to the account holder if it believes that this document is defective, incorrect, negligently prepared or unfit for its authorized use. Under no circumstances may Clear Capital forms or their contents be published, copied, replicated, or mimicked.

Client(s): Wedgewood Inc Property ID: 34103030 Effective: 04/14/2023 Page: 14 of 14