3218 PALSTON BEND LANE

HOUSTON, TX 77014 Loan Number

\$195,000 • As-Is Value

54285

by ClearCapital

Please Note: This report was completed with the following assumptions: Market Approach: **Fair Market Price**, Marketing Time: **Typical**. Important additional information relating to this report, including use and restrictions, is contained in an attached addendum which is an integral part of this report.

Address Inspection Date Loan Number Borrower Name	3218 Palston Bend Lane, Houston, TX 77014 07/07/2023 54285 Breckenridge Property Fund 2016 LLC	Order ID Date of Report APN County	8817888 07/07/2023 12333100100 Harris	Property ID	34337703
Tracking IDs					
Order Tracking ID	07.06.23 BPO Request	Tracking ID 1	07.06.23 BPO Re	equest	
Tracking ID 2		Tracking ID 3			

General Conditions

Owner	Kuykendahl Shakira	Condition Comments
R. E. Taxes	\$3,126	Based on exterior observation, subject property is in Average
Assessed Value	\$123,601	condition. No immediate repair or modernization required.
Zoning Classification	Residential	
Property Type	SFR	
Occupancy	Occupied	
Ownership Type	Fee Simple	
Property Condition	Average	
Estimated Exterior Repair Cost	\$0	
Estimated Interior Repair Cost	\$0	
Total Estimated Repair	\$0	
НОА	No	
Visible From Street	Visible	
Road Type	Public	

Neighborhood & Market Data

Location Type	Urban	Neighborhood Comments	
Local Economy	Stable	The subject is located in a suburban neighborhood with stable	
Sales Prices in this Neighborhood	Low: \$145,600 High: \$236,400	property values and a balanced supply Vs demand of homes. The economy and employment conditions are stable.	
Market for this type of property	Remained Stable for the past 6 months.		
Normal Marketing Days	<180		

by ClearCapital

3218 PALSTON BEND LANE

HOUSTON, TX 77014

\$195,000 • As-Is Value

54285

Loan Number

Current Listings

	Subject	Listing 1	Listing 2	Listing 3 *
Street Address	3218 Palston Bend Lane	3339 Atherton Canyon Lane	14314 Larkhall Lane	2915 Loganberry Park Lane
City, State	Houston, TX	Houston, TX	Houston, TX	Houston, TX
Zip Code	77014	77014	77014	77014
Datasource	Tax Records	MLS	MLS	MLS
Miles to Subj.		0.13 1	0.17 ¹	0.24 1
Property Type	SFR	SFR	SFR	SFR
Original List Price \$	\$	\$185,000	\$210,000	\$210,000
List Price \$		\$185,000	\$210,000	\$210,000
Original List Date		06/14/2023	06/29/2023	06/07/2023
$DOM \cdot Cumulative DOM$		22 · 23	7 · 8	29 · 30
Age (# of years)	19	18	20	20
Condition	Average	Average	Average	Average
Sales Type		Fair Market Value	Fair Market Value	Fair Market Value
Location	Neutral ; Residential	Neutral ; Residential	Neutral ; Residential	Neutral ; Residential
View	Neutral ; Residential	Neutral ; Residential	Neutral ; Residential	Neutral ; Residential
Style/Design	2 Stories Town House	2 Stories Town House	2 Stories Town House	2 Stories Town House
# Units	1	1	1	1
Living Sq. Feet	1,683	1,683	1,636	1,636
Bdrm · Bths · ½ Bths	3 · 2 · 1	3 · 2 · 1	3 · 2 · 1	3 · 2 · 1
Total Room #	7	7	7	7
Garage (Style/Stalls)	Attached 2 Car(s)	Attached 2 Car(s)	Attached 2 Car(s)	Attached 2 Car(s)
Basement (Yes/No)	No	No	No	No
Basement (% Fin)	0%	0%	0%	0%
Basement Sq. Ft.				
Pool/Spa				
Lot Size	0.07 acres	0.08 acres	0.06 acres	0.08 acres
Other	None	None	None	None

* Listing 3 is the most comparable listing to the subject.

¹ Comp's "Miles to Subject" was calculated by the system.

² Comp's "Miles to Subject" provided by Real Estate Professional.

³ Subject \$/ft based upon as-is sale price.

 $\label{eq:Listing Comments} \ensuremath{\mathsf{Why}} \ \ensuremath{\mathsf{the comparable listing is superior or inferior to the subject}.$

Listing 1 Active1 => Net Adjusted Value= \$185000 The property is similar in style type and view type to the subject.

Listing 2 Active2 => Net Adjusted Value= \$210000 The property is similar in lot size and bed count to the subject.

Listing 3 Active3 => Net Adjusted Value= \$210000 The property is similar in lot size and view type to the subject.

by ClearCapital

3218 PALSTON BEND LANE

HOUSTON, TX 77014

\$195,000 • As-Is Value

54285

Loan Number

Recent Sales

	Subject	Sold 1	Sold 2 *	Sold 3
Street Address	3218 Palston Bend Lane	3114 Palston Bend Lane	14319 Larkhall Lane	3146 Palston Bend Lane
City, State	Houston, TX	Houston, TX	Houston, TX	Houston, TX
Zip Code	77014	77014	77014	77014
Datasource	Tax Records	MLS	MLS	MLS
Miles to Subj.		0.07 ¹	0.14 1	0.03 1
Property Type	SFR	SFR	SFR	SFR
Original List Price \$		\$194,900	\$189,999	\$198,900
List Price \$		\$179,900	\$189,999	\$198,900
Sale Price \$		\$182,000	\$194,700	\$197,000
Type of Financing		Conventional	Conventional	Conventional
Date of Sale		03/10/2023	03/07/2023	04/21/2023
DOM · Cumulative DOM	•	111 · 111	46 · 46	17 · 17
Age (# of years)	19	19	19	19
Condition	Average	Average	Average	Average
Sales Type		Fair Market Value	Fair Market Value	Fair Market Value
Location	Neutral ; Residential	Neutral ; Residential	Neutral ; Residential	Neutral ; Residential
View	Neutral ; Residential	Neutral ; Residential	Neutral ; Residential	Neutral ; Residential
Style/Design	2 Stories Town House	2 Stories Town House	2 Stories Town House	2 Stories Town House
# Units	1	1	1	1
Living Sq. Feet	1,683	1,683	1,644	1,683
Bdrm · Bths · ½ Bths	3 · 2 · 1	3 · 2 · 1	3 · 2 · 1	3 · 2 · 1
Total Room #	7	7	7	7
Garage (Style/Stalls)	Attached 2 Car(s)	Attached 2 Car(s)	Attached 2 Car(s)	Attached 2 Car(s)
Basement (Yes/No)	No	No	No	No
Basement (% Fin)	0%	0%	0%	0%
Basement Sq. Ft.				
Pool/Spa				
Lot Size	0.07 acres	0.06 acres	0.06 acres	0.06 acres
Other	None	None	None	None
Net Adjustment		\$0	\$0	\$0
Adjusted Price		\$182,000	\$194,700	\$197,000

* Sold 2 is the most comparable sale to the subject.

¹ Comp's "Miles to Subject" was calculated by the system.

² Comp's "Miles to Subject" provided by Real Estate Professional.

³ Subject \$/ft based upon as-is sale price.

Reasons for Adjustments Why the comparable sale is superior or inferior to the subject.

Sold 1 Sold1 => Net Adjusted Value= \$182000 The property is similar in lot size and view type to the subject.

Sold 2 Sold2 => Net Adjusted Value= \$194700 The property is similar in style type and view type to the subject.

Sold 3 Sold3 => Net Adjusted Value= \$197000 The property is similar in lot size and bed count to the subject.

3218 PALSTON BEND LANE

HOUSTON, TX 77014

\$195,000 • As-Is Value

54285

Loan Number

Subject Sales & Listing History

Current Listing S	tatus	Not Currently L	isted	Listing Histor	y Comments		
Listing Agency/F	ïrm			None Noted	l		
Listing Agent Na	me						
Listing Agent Ph	one						
# of Removed Lis Months	stings in Previous 12	0					
# of Sales in Pre Months	evious 12	0					
Original List Date	Original List Price	Final List Date	Final List Price	Result	Result Date	Result Price	Source

Marketing Strategy As Is Price Repaired Price Suggested List Price \$205,000 \$205,000 Sales Price \$195,000 \$195,000 30 Day Price \$190,000 - Comments Regarding Pricing Strategy -

Used sales over 3 months old due to the lack of more recent sales from the subject's immediate area. To locate comparables, it was necessary to exceed style and lot size. Comparables (CS1, CS2) received multiple offers which resulted in an increased final sale price relative to list price. Subject is located near busy street, educational institutions, water bodies, worship place and commercial buildings. However, this will not impact subject market value. In delivering final valuation, most weight has been placed on CS2 and LC3, as they are most similar to subject condition and overall structure. Subject attributes are from Tax record.

HOUSTON, TX 77014



Clear Capital Quality Assurance Comments Addendum

Reviewer's The broker's as-is conclusion reflects the market for the subject. Comps are within a reasonable distance, relatively current, and accurately reflect **Notes** the subject's defining characteristics. Thus, the as-is conclusion appears to be adequately supported.

DRIVE-BY BPO by ClearCapital

3218 PALSTON BEND LANE

HOUSTON, TX 77014

 54285
 \$195,000

 Loan Number
 • As-Is Value

Subject Photos



Front



Address Verification



Street

by ClearCapital

3218 PALSTON BEND LANE

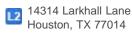
HOUSTON, TX 77014

Listing Photos

3339 Atherton Canyon Lane Houston, TX 77014



Front





Front



2915 Loganberry Park Lane Houston, TX 77014



Front

Effective: 07/07/2023

by ClearCapital

3218 PALSTON BEND LANE

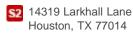
HOUSTON, TX 77014

Sales Photos

S1 3114 Palston Bend Lane Houston, TX 77014



Front





Front



3146 Palston Bend Lane Houston, TX 77014



Front

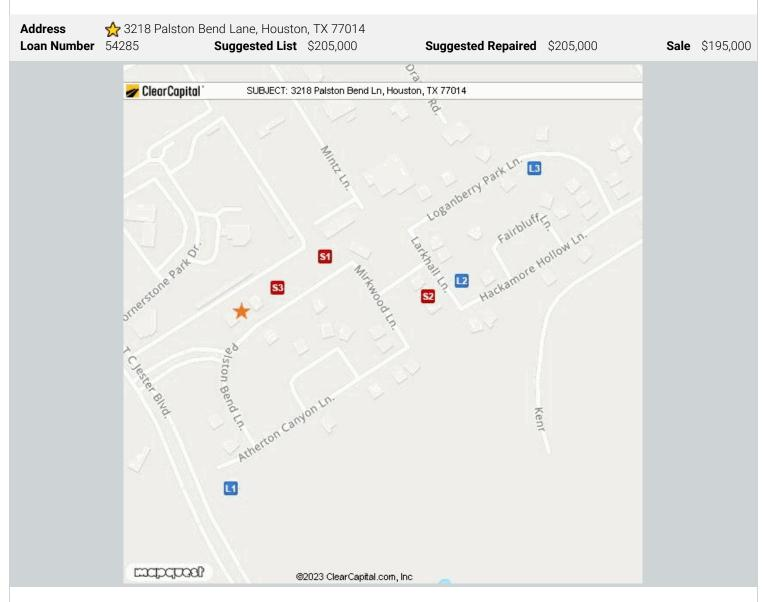
3218 PALSTON BEND LANE

HOUSTON, TX 77014

\$195,000 54285 As-Is Value

Loan Number

ClearMaps Addendum



Comparable	Address	Miles to Subject	Mapping Accuracy
Subject	3218 Palston Bend Lane, Houston, TX 77014		Parcel Match
Listing 1	3339 Atherton Canyon Lane, Houston, TX 77014	0.13 Miles 1	Parcel Match
Listing 2	14314 Larkhall Lane, Houston, TX 77014	0.17 Miles 1	Parcel Match
Listing 3	2915 Loganberry Park Lane, Houston, TX 77014	0.24 Miles 1	Parcel Match
Sold 1	3114 Palston Bend Lane, Houston, TX 77014	0.07 Miles 1	Parcel Match
Sold 2	14319 Larkhall Lane, Houston, TX 77014	0.14 Miles 1	Parcel Match
Sold 3	3146 Palston Bend Lane, Houston, TX 77014	0.03 Miles 1	Parcel Match

¹ The Comparable "Distance from Subject" value has been calculated by the Clear Capital system.

² The Comparable "Distance from Subject" value has been provided by the Real Estate Professional.

3218 PALSTON BEND LANE

HOUSTON, TX 77014

Addendum: Report Purpose

Market Approach and Market Time

The Market Approach of this report, as established by the customer, is: **Fair Market Price**. (See definition below.) The Marketing Time as specified by the customer is **Typical**. (See definition below.)

Definitions: Fair Market Price	A price at which the property would sell between a willing buyer and a willing seller neither being compelled by undue pressure and both having reasonable knowledge of relevant facts.
Distressed Price	A price at which the property would sell between a willing buyer and a seller acting under duress.
Marketing Time	The amount of time the property is exposed to a pool of prospective buyers before going into contract. The customer either specifies the number of days, requests a marketing time that is typical to the subject's market area and/or requests an abbreviated marketing time.
Typical for Local Market	The estimated time required to adequately expose the subject property to the market resulting in a contract of sale.

HOUSTON, TX 77014

Addendum: Report Purpose - cont.

Report Instructions

This section shows the instructions that were approved by the customer and provided to the broker prior to completing the report. Instructions last updated: 7/17/2017

Purpose:

Please determine a fair market price for this property at which it would sell in a typical marketing time for the area. Customer Specific Requests:

the property is service

If the property is commercial or mixed use, please stop and contact Clear Capital as soon as possible

Form Help:

There are blue question marks (?) throughout this form. These are designed to offer guidance for that particular section of the form. Please click on them for help.

Comparable Requirements:

1. Please use fair market comps from the same neighborhood, block or subdivision whenever possible.

2. Please only use REO comparables if the market is driven by REOs and they are comparable in characteristics and condition.

3. Please use comps that have closed in the past 3 months to show the current market conditions or comment in the report if this is not possible. In rapidly changing markets, active listing comps should be given equal or greater weight than sold comps in your analysis.

Standard Instructions:

1. Clear Capital Code Of Conduct - Please make sure that you are always abiding by the Clear Capital Code of Conduct when completing valuation reports.

2. If the subject is currently listed, please consider all available information pertaining to the subject's condition. This information should be utilized when developing the assumption of the subject's condition.

3. Use the subject characteristics provided in the report Grid (if preloaded) to evaluate the property. This information is from a full interior appraisal and is assumed to be most accurate. If your inspection reveals obvious inaccuracies, please explain in the narrative of the report.

4. Include sufficient detail to help our mutual customer gain a complete understanding of the subject's neighborhood such as neighborhood desirability, amenities, parks, schools, commercial or industrial influences, REO activity, traffic, board-up-homes, etc.

5. Do not approach occupants or owners.

6. If the subject is a Commercial property, contact Clear Capital immediately at 530-582-5011 for direction on how to proceed with the report. 7. Please do not accept if you or your office has completed a report on this property in the last month, are currently listing this property, or have any vested interest in the subject property.

8. Clear Capital does not allow any log ins from IP addresses from foreign countries. This includes, but is not limited to; data entry services, form completion services, etc. Also, it is against Clear Capital code of conduct to share your password with anyone who is not a W2 employee in your office.

9. Clear Capital and our mutual customers greatly appreciate your expertise. If you cannot personally inspect the property, select comparables, and determine a price for the subject, please do not accept this report. Per the standards and guidelines adopted by Clear Capital and other industry leaders, the use of assistants to complete any of the aforementioned tasks is not permitted.

3218 PALSTON BEND LANE

HOUSTON, TX 77014



Report Instructions - cont.

Due to the importance of an independent opinion of price, please do not discuss your price with anyone or be influenced by list price, pending offers, accept comp packets, repair estimates or the listing agent's opinion.

1. One current, original photo of the front of the subject 2. One address verification photo 3. One street scene photo looking down the street 4. MLS listing and sold comp photos required, please comment if no MLS.

3218 PALSTON BEND LANE

HOUSTON, TX 77014

54285 \$195,000 Loan Number • As-Is Value

Broker Information

Broker Name	Amandeep Punia	Company/Brokerage	B Spot Real Estate Investment LLC
License No	694010	Address	3403 West T C Jester Blvd #401 Houston TX 77018
License Expiration	09/30/2023	License State	ТХ
Phone	2813015017	Email	andypunia2000@gmail.com
Broker Distance to Subject	12.41 miles	Date Signed	07/07/2023

By confirming the above contact and real estate license information and submitting the report, the above signed hereby certifies and agrees that: 1) I personally took the pictures, selected comparables, and determined the price conclusion. 2) To the best of my knowledge, the statements of fact contained in this report are true and correct. 3) The reported analyses, opinions, and conclusions are my personal, impartial, and unbiased professional analyses, opinions, and conclusions. 4) I have no present or prospective interest in the property that is the subject of this report and no personal interest with respect to the parties involved. 5) I have no bias with respect to the property that is the subject of this report and no personal interest with respect to the parties involved. 5) I have no bias with respect to the property that is the subject of this report or to the parties involved with this assignment. 6) My compensation for completing this assignment is not contingent upon the development or reporting of a predetermined price point. 7) I did not base, either partially or completely, my analysis and/or opinion and conclusions in this report on race, color, religion, sex, age, marital status, handicap, familial status, or national origin of either the prospective owners or occupants of the subject property or of the present owners or occupants of the subject property or on any other basis prohibited by law. 8) I maintain errors and omissions insurance, to the extent required by state law, for all liability associated with the preparation of this Report.

Disclaimer

THIS REPORT SHOULD NOT BE CONSIDERED AN APPRAISAL. In making any decision that relies upon my work, you should know that I have not followed the guidelines for development of an appraisal or analysis contained in the Uniform Standards of Professional Appraisal Practice of the Appraisal Foundation.

Unless otherwise specifically agreed to in writing:

The intended purpose of this report is to assist the Clear Capital account holder in making decisions within the scope of applicable statutory and regulatory requirements and performing required due diligence. This document is provided solely for the use of the Clear Capital account holder and not any other party, is not intended as any guarantee of value and/or condition of the subject property and should not be relied on as such. In the event that this document is found to be defective, incorrect, negligently prepared or unfit for its authorized use, Clear Capital's sole liability shall be to promptly refund the total fee expended by the account holder for this report or to replace it at no charge to the account holder, but in no event shall Clear Capital be responsible to the account holder for any indirect or consequential damages whatsoever. This warranty is in lieu of all other warranties, express or implied, except where otherwise required by law. The account holder shall notify Clear Capital within thirty (30) days of this report's delivery to the account holder if it believes that this document is defective, incorrect, negligently prepared or unfit for its authorized use. Under no circumstances may Clear Capital forms or their contents be published, copied, replicated, or mimicked.